





Early diagenesis impact on Holocene sedimentary recording in the **Bay of Biscay – cruise CADIAC, 2009**

Pierre ANSCHUTZ¹, Céline CHARBONNIER¹, Aurélia MOURET², Sabine SCHMIDT¹, Hélène HOWA²

¹UMR CNRS 5805 EPOC (Environnements et Paléo-environnements Océaniques et Continentaux), Université de Bordeaux. p.anschutz@epoc.u-bordeaux1.fr

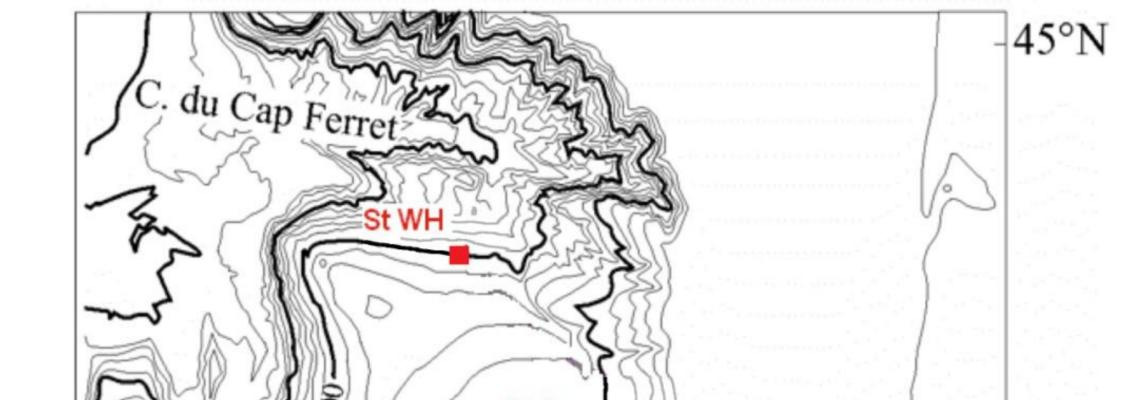
²UMR CNRS 6112 LPG - BIAF (Bio-Indicateurs Actuels et Fossiles), Université d'Angers

Context

Early diagenesis processes in the Bay of Biscay have been studied in the mid-2000 on short multi-tube cores (cruises OXYBENT-FORAMPROX-PECH, Côtes de la Manche). In order to complete the data base and to characterize deep anoxic processes, 1 to 3 meters long piston cores were collected at 150, 550, 1000 and 2000m water depth on the continental slope of the southeastern part of the Bay of Biscay during the cruise CADIAC (Côtes de la Manche, 2009). The aim of this work was to determine how a recorded signal can be changed in the several thousand-year situation of the Holocene period. The sediment consists of a muddy facies deposited continuously during the Holocene.

The cruise CADIAC – work onboard

Study area






Figure 2: some pictures of the work onboard; (A) boarding of the Kullenberg corer; (B) conditioning the core.



Profiles of dissolved compounds directly produced from organic matter mineralization have been obtained from a continuum between short cores and Kullenberg cores. They indicate that biogeochemical processes of organic matter degradation occur deeply in the sediments, all along the Holocene sequence and beyond. Three major interfaces have been identified to influence the transformation of geochemical proxies.

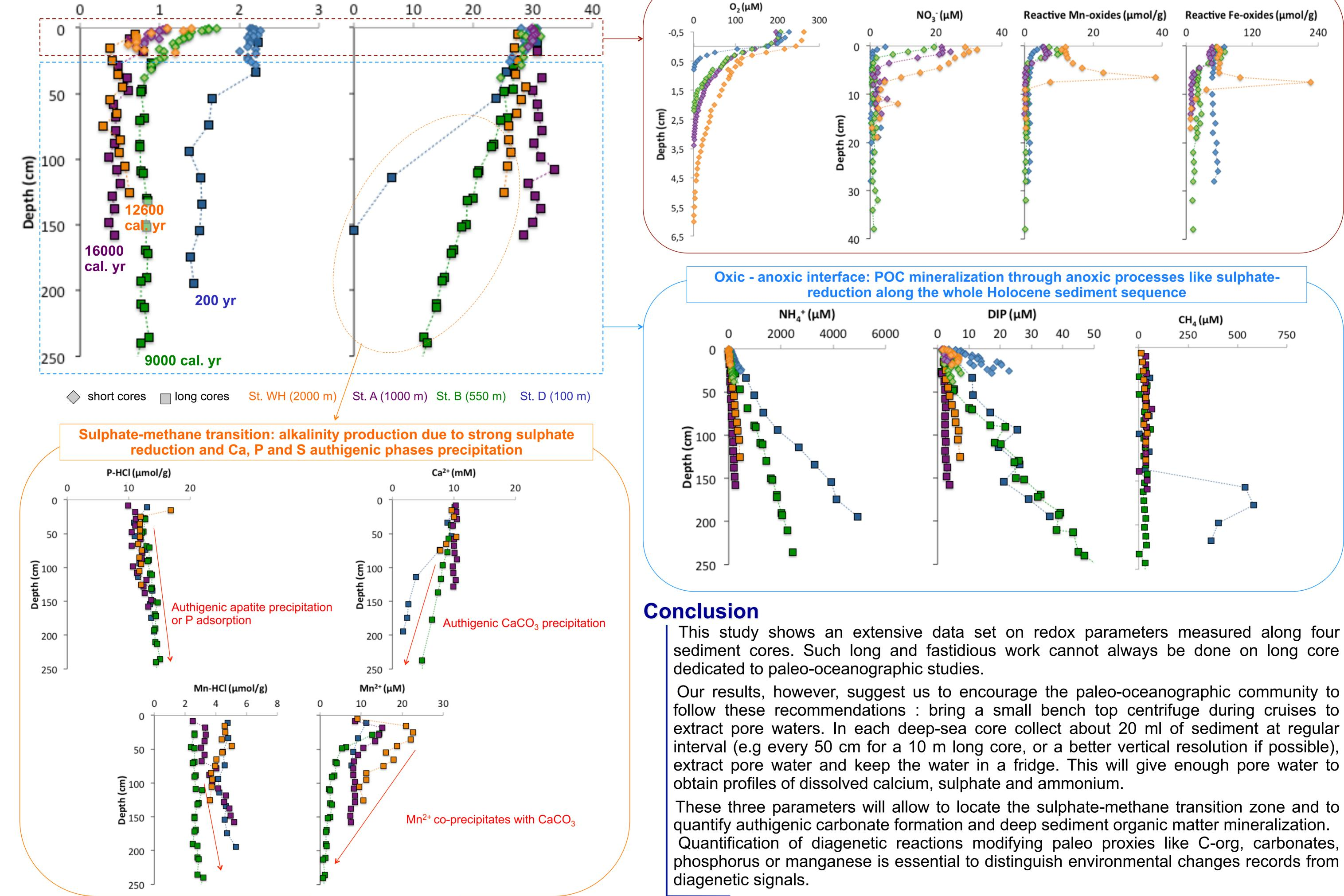
water – sediment: oxic/suboxic processes oxic – anoxic: sulphate-reduction processes

St A 44°N St D 2°W 3°W

Station	Position		Water depth (m)	Core lenght (cm)
D	43°42.00'N	1°33.45'W	150	210
В	43°50.31'N	2°03.47'W	550	250
Α	44°10.24'N	2°20.06'W	1000	160
WH	44°32.52'N	2°37.23'W	2000	130

Figure 1: map of the southeastern part of the Bay of Biscay; location, water depth and core length of the studied stations.

sulphate-methane: authigenic phases of Ca, P and S



These three parameters will allow to locate the sulphate-methane transition zone and to